ORDINANCE NO. 110.24

AN ORDINANCE OF THE CITY OF BURNSIDE, KENTUCKY ANNEXING 1.09
ACRES OWNED BY SOUTHERN PETROLEUM, INC. LOCATED ON THE WEST
SIDE OF U.S. HIGHWAY approx. 450' SOUTH OF THE CENTERLINE
INTERSECTION OF US HWY. 27 AND BOAT DOCK ROAD AND CONTIGUOUS
TO THE PRESENT CITY LIMITS.

WHEREAS, the subject property of this Ordinance is urban in character or suitable for development for urban purposes and no part of this area is to be annexed is included within the boundary of another incorporated city, and the City has declared it desirable to annex the proposed unincorporated territory; and

WHEREAS, the said owner of record of the subject property to be annexed has consented in writing to the proposed annexation as shown by his Consent dated January 16, 2014, and therefore, pursuant to KRS 81A.412, there is not a requirement for a notification ordinance as required by KRS 81A.420 or notice requirements of KRS 81A.425 or a waiting period of 60 days as provided by KRS 81A.420 (2) prior to enacting a final ordinance annexing the subject area; and


WHEREAS, this Ordinance is authorized by KRS 81A.412;

NOW, THEREFORE, PURSUANT TO THE AUTHORITY OF CHAPTER 81A OF THE KENTUCKY REVISED STATUTES (KRS) AND OTHER APPLICABLE LAW, BE IT ORDAINED BY THE COMMON COUNCIL OF THE CITY OF BURNSIDE:

The City of Burnside has declared the following described property, by reason of present use and potential, to be urban in character and/or suitable for urban purposes without reasonable delay, therefore the City finds it desirable to annex the proposed unincorporated territory owned by Southern Petroleum, Inc. and said property is hereby annexed into the territorial limits of the City of Burnside, Kentucky, a fourth class municipality, pursuant to the provisions of KRS Chapter 81A.410 et seq:

The property to be annexed is more fully described as follows:

A certain tract or parcel of land located adjacent to the existing City limits of Burnside, Kentucky on the west side of U.S. Highway 27, approx. 450' south of the centerline intersection of US Hwy. 27 and Boat Dock Road, and being more particularly described as follows:



The following description was prepared by Anthony G. Thompson PLS #3630 of AGT Land Surveying, Firm Permit #496. Said description was based on an actual GPS field survey in part, of some of monuments found along U.S. Highway 27 right-of-way. Calls taken from Tract 1 of Deed to Southern Petroleum, Inc. Deed Book 909, page 077, other Deeds, plats and PVA information of record in the Pulaski County Court House, and right-of-way data obtained from the Kentucky Transportation Cabinet, plans for U.S. Highway 27, also calls taken from previous annexation surveys for the City of Burnside. The purpose of this annexation survey is to delineate the limits of the aforesaid annexation. It does not in any way reflect a determination of the individual parcel boundaries and should not be used for that purpose.

Beginning at a point, located at the northwest right-of-way intersection of U.S. Highway 27 and Waitsboro Rec. Road, having a KY State Plane single zone coordinate of (N: 3,531,413.480, E: 5,248,745.886).

Thence with said Waitsboro Rec. Road S 83°12'41" W, 116.35' to a point in the east right-of-way of Old Monticello Road;

Thence with said right-of-way N 09°20'08" W, 239.08' to a point at the right-of-way intersection of said and Boat Dock Road;

Thence with said Road N 61°30'03" E, 247.31' to a point on the west right-of-way of said US Highway 27. Said point further described as being in the City limit line of Burnside, Kentucky per Ordinance #110.10;


Thence with said right-of-way the following (3) three calls:

- 1) a curve to the left, radius of 3914.70', arc length 190.78', chord bearing S 00°59'14" W, 190.76' to a point;
- 2) S 89°02'27" W, 65.00' to a point;
- 3) a curve to the left, radius of 3979.70', arc length 148.44', chord bearing S 02°01'40'' E, 148.43' to a point to the point of Beginning

Said Annex boundary having an area of 1.09 acres.

- II. The Ordinance shall become effective on the date of its passage and publication in the Commonwealth Journal as required by KRS Chapter 424.
- III. Upon final annexation, the annexed property shall retain the zoning classification of C-2 Commercial until changed by zoning map amendments and/or other proper procedure.

First Reading:01/27/2014 Second Reading:02/03/2014 Date of Publication02/14/2014	
	Ronald Jones, Mayor
Crissa Morris, City Clerk	



The following description was prepared by Anthony G. Thompson PLS #3630 of AGT Land Surveying, Firm Permit #496. Said description was based on an actual GPS field survey in part, of some of monuments found along U.S. Highway 27 right-of-way. Calls taken from Tract 1 of Deed to Southern Petroleum, Inc. Deed Book 909, page 077, other Deeds, plats and PVA information of record in the Pulaski County Court House, and right-of-way data obtained from the Kentucky Transportation Cabinet, plans for U.S. Highway 27, also calls taken from previous annexation surveys for the City of Burnside. The purpose of this annexation survey is to delineate the limits of the aforesaid annexation. It does not in any way reflect a determination of the individual parcel boundaries and should not be used for that purpose.

Beginning at a point, located at the northwest right-of-way intersection of U.S. Highway 27 and Waitsboro Rec, Road, having a KY State Plane single zone coordinate of (N: 3,531,413.480, E: 5,248,745.886).

Thence with said Waitsboro Rec. Road S 83°12'41" W, 116.35' to a point in the east right-of-way of Old Monticello Road;

Thence with said right-of-way N 09°20'08" W, 239.08' to a point at the right-of-way intersection of said and Boat Dock Road;

Thence with said Road N 61°30'03" E, 247.31' to a point on the west right-of-way of said US Highway 27, Said point further described as being in the City limit line of Burnside, Kentucky per Ordinance #110.10;

Thence with said right-of-way the following (3) three calls:

1) a curve to the left, radius of 3914.70', are length 190.78', chord bearing S 00°59'14" W, 190.76' to a point; 2) S 89°02'27" W, 65.00' to a point;


3) a curve to the left, radius of 3979.70', arc length 148.44', chord bearing S 02°01'40" E, 148.43' to a point to the point of Beginning

Said Annex boundary having an area of 1.09 acres.

- II. The Ordinance shall become effective on the date of its passage and publication in the Commonwealth Journal as required by KRS Chapter 424.
- III. Upon final annexation, the annexed property shall retain the zoning classification of C-2 Commercial until changed by zoning map amendments and/or other proper procedure.

First Reading: 01 37 Second Reading: _

Date of Publication &



City of Burnside – Southern Petroleum, Annexation Ordinance # 110,24

Description

A certain tract or parcel of land located adjacent to the existing City limits of Burnside, Kentucky on the west side of U.S. Highway 27, approx. 450' south of the centerline intersection of US Hwy. 27 and Boat Dock Road, and being more particularly described as follows:

The following description was prepared by Anthony G. Thompson PLS #3630 of AGT Land Surveying, Firm Permit #496. Said description was based on an actual GPS field survey in part, of some of monuments found along U.S. Highway 27 right-of-way. Calls taken from Tract 1 of Deed to Southern Petroleum, Inc. Deed Book 909, page 077, other Deeds, plats and PVA information of record in the Pulaski County Court House, and right-of-way data obtained from the Kentucky Transportation Cabinet, plans for U.S. Highway 27, also calls taken from previous annexation surveys for the City of Burnside. The purpose of this annexation survey is to delineate the limits of the aforesaid annexation. It does not in any way reflect a determination of the individual parcel boundaries and should not be used for that purpose.

Beginning at a point, located at the northwest right-of-way intersection of U.S. Highway 27 and Waitsboro Rec. Road, having a KY State Plane single zone coordinate of (N: 3,531,413.480, E: 5,248,745.886).

Thence with said Waitsboro Rec. Road S 83°12'41" W, 116.35' to a point in the east right-ofway of Old Monticello Road;

Thence with said right-of-way N 09°20'08" W, 239.08' to a point at the right-of-way intersection of said and Boat Dock Road;

Thence with said Road N 61°30'03" E, 247.31' to a point on the west right-of-way of said US Highway 27, Said point further described as being in the City limit line of Burnside, Kentucky per Ordinance #110.10;

Thence with said right-of-way the following (3) three calls:

I) a curve to the left, radius of 3914.70', arc length 190.78', chord bearing S 00°59'14" W, 190.76' to a point;

2) S 89°02'27" W, 65.00' to a point;

3) a curve to the left, radius of 3979,70', arc length 148.44', chord bearing S 02°01'40" E, 148.43' to a point to the point of Beginning

Said Annex boundary having an area of 1.09 acres.

ANTHONY G.

ANTHONY G.

THOMPSON

3630

LICENSED

PROFESSIONAL

LAND SURVEYOR

CHILDWIND

Anthony G. Thompson PLS 3630 Date

SHEET NO. 1 of 2

