## ORDINANCE #110.102

2

2.3

## ORDINANCE NO. 110.26 (Note: incorrectly read as 110.17 on first reading)

## ORDINANCE OF THE CITY OF BURNSIDE, KY ANNEXING .45 ACRES OWNED BY LEES FORD HOTELS LLC, LOCATED AT 21 LEE'S FORD DOCK RD., NANCY, KY AND CONTIGUOUS TO THE PRESENT CITY LIMITS.

WHEREAS, the subject property of this Ordinance is urban in character or suitable for development for urban purposes and no part of this are to be annexed is included within the boundary of another incorporated city, and the City has declared it desirable to annex the proposed unincorporated territory; and

WHEREAS, the said owners of record of the subject property to annexed have consented in writing to the proposed annexation as shown by their Consent dated November 4, 2013, and therefore, pursuant to KRS 81A.412, there is not a requirement for a notification ordinance as required by KRS 81A.420 or notice requirements of KRS 81A.425 or a waiting period of 60 days as provided by KRS 81A.420 (2) prior to enacting a final ordinance annexing the subject area; and

WHEREAS, this Ordinance is authorized by KRS 81A.412;


NOW, THEREFORE, PURSUANT TO THE AUTHORITY OF CHAPTER 81A OF THE KENTUCKY REVISED STAUTES (KRS) AND OTHER APPLICABLE LAW, BE IT ORDAINED BY THE COMMON COUNCIL OF THE CITY OF BURNSIDE:

L The city of Burnside has declared the following described property, by reason of present use and potential, to be urban in character and/or suitable for urban purposes without reasonable delay, therefore the City finds it desirable to annex the proposed unincorporated territory owned by Lee's Ford Hotel, LLC, and said property is hereby annexed into the territorial limits of the City of Burnside, Kentucky, a fourth class municipality, pursuant to the provisions of KRS Chapter 81A.410 et seq:

The property to be annexed is more fully described as follows:

A certain tract or parcel of land located adjacent to the existing City limits of Burnside, Kentucky on the south side of Lee's Ford Boat Dock Road, and being more particularly described as follows:

The following description was prepared by Anthony G. Thompson PLS #3630 of AGT Land Surveying, Firm Permit #496. Said description was based on the following information: Calls taken from Deed to Lee's Ford Hotels, LLC (Deed Book 762, page



249), plat of Lee's Ford Hotels, LLC (Plat Cabinet 1, slide 227), also calls taken from previous annexation surveys for the City of Burnside. The purpose of this annexation survey is to delineate the limits of the aforesaid annexation. It does not in any way reflect a determination of the individual parcel boundaries and should not be used for that purpose.

Beginning at a U.S.A.C.E. monument stamped W 2381-6, having a KY State Plane single zone coordinate of (N: 3,542,971.165, E: 5,233,625.693). Said point further described as being in the City limit line of Burnside, Kentucky per Ordinance #110.5;


Thence N 69°26'09" W a distance of 32.38' to a point;
Thence N 68°21'15" W a distance of 59.05' to a point;
Thence N 75°27'21" W a distance of 52.00' to a point;
Thence N 88°15'54" W a distance of 16.08' to a point;
Thence N 53°39'39" W a distance of 20.76' to a point;
Thence N 76°11'31" W a distance of 44.52' to a point;
Thence N 61°37'44" W a distance of 48.58' to a point;
Thence N 50°12'22" W a distance of 37.22' to a point;
Thence N 67°33'40" W a distance of 38.13' to a point;
Thence N 76°02'58" W a distance of 58.27' to a point;
Thence S 89°23'10" W a distance of 45.91' to a point;
Thence N 04°04'44" W a distance of 114.48' to a point;
Thence N 85°53'53" E a distance of 86.55' to a point;
Thence N 86°10'09" E a distance of 59.07' to a point;
Thence S 09°40'26" W a distance of 56.76' to a point;
Thence S 03°38'21" E a distance of 12.04' to a point;
Thence S 86°08'43" W a distance of 5.87' to a point;
Thence S 10°42'33" W a distance of 63.84' to a point;
Thence S 66°01'10" E a distance of 339.26' to the point of beginning.

÷

Said Annex boundary having an area of 19,663 Square Feet or 0.45 acres.

 The Ordinance shall become effective on the date of its passage and publication in the Commonwealth Journal as required by KRS Chapter 424.

III. Upon final annexation, the annexed property shall retain the zoning classification of C-2 Commercial until changed by zoning map amendments and/or other proper procedure.




First Reading: \_\_\_\_\_11/4/2014\_\_\_\_\_ Second Reading: \_\_\_02/03/2014\_\_\_\_\_ Date of Publication\_02/18/2014\_\_\_\_\_

Ronald Jones, Mayor

Crissa Morris, City Clerk






First Reading: \_\_\_\_\_11/4/2014\_\_\_\_\_ Second Reading: D3/D3/144Date of Publication \_\_\_\_\_\_C3/18/144

Cressa Moiros Crissa Morris, Gity Clerk

Royald Jones, Mayor



## City of Burnside – Lee's Ford Hotels, LLC., Annexation Ordinance # 110.26 Description

A certain tract or parcel of land located adjacent to the existing City limits of Burnside, Kentucky on the south side of Lee's Ford Boat Dock Road, and being more particularly described as follows:

The following description was prepared by Anthony G. Thompson PLS #3630 of AGT Land Surveying, Firm Permit #496. Said description was based on the following information: Calls taken from Deed to Lee's Ford Hotels, LLC (Deed Book 762, page 249), plat of Lee's Ford Hotels, LLC (Plat Cabinet 1, slide 227), also calls taken from previous annexation surveys for the City of Burnside. The purpose of this annexation survey is to delineate the limits of the aforesaid annexation. It does not in any way reflect a determination of the individual parcel boundaries and should not be used for that purpose.

**Beginning** at a U.S.A.C.E. monument stamped W 2381-6, having a KY State Plane single zone coordinate of (N: 3,542,971.165, E: 5,233,625,693). Said point further described as being in the City limit line of Burnside, Kentucky per Ordinance #110.5;

Thence N 69°26'09" W a distance of 32.38' to a point; Thence N 68°21'15" W a distance of 59.05' to a point; Thence N 75°27'21" W a distance of 52.00' to a point; Thence N 88°15'54" W a distance of 16.08' to a point; Thence N 53°39'39" W a distance of 20.76' to a point; Thence N 76°11'31" W a distance of 44.52' to a point; Thence N 61°37'44" W a distance of 48,58' to a point; Thence N 50°12'22" W a distance of 37.22' to a point; Thence N 67°33'40" W a distance of 38.13' to a point; Thence N 76°02'58" W a distance of 58.27' to a point; Thence S 89°23'10" W a distance of 45.91' to a point; Thence N 04°04'44" W a distance of 114.48' to a point; Thence N 85°53'53" E a distance of 86.55' to a point; Thence N 86°10'09" E a distance of 59.07' to a point; Thence S 09°40'26" W a distance of 56.76' to a point; Thence S 03°38'21" E a distance of 12.04' to a point; Thence S 86°08'43" W a distance of 5.87' to a point; Thence S 10°42'33" W a distance of 63.84' to a point; Thence S 66°01'10" E a distance of 339.26' to the point of beginning.

Said Annex boundary having an area of 19,663 Square Feet or 0.45 acres.

ANTHONY G. THOMPSON 3630 LICENSED PROFESSIONAL LAND SURVEYOR

02 - 03 - 14Anthony G. Thompson PLS 3630 Date

SHEET NO. 1 of 2

